

International Boundary and Water Commission United States Section

For immediate release March 13, 2024

USIBWC Southeast Arizona Citizens Forum Public Meeting on March 19, 2024

The United States Section of the International Boundary and Water Commission (USIBWC) Southeast Arizona Citizens Forum board is pleased to announce that it will host an in-person and virtual public meeting on Tuesday, March 19, 2024, from 4-6pm MST.

Dr. Sharon B. Megdal, Director of the Water Resource Research Center at the University of Arizona, will provide an update on the status of the Transboundary Aquifer Assessment Program (TAAP), including the five-year strategic plan put together by the participating water institutes and USGS, along with the status of the request for congressional reauthorization.

Matt Narter, R.G., Senior Hydrogeologist at the Arizona Department of Environmental Quality, will outline the ways that in recent years there have been many scientific, regulatory, and legal developments related to PFAS (per- and polyfluoroalkyl substances). The ADEQ will discuss the agency's efforts to identify the impacts of PFAS in Arizona, prepare for expected federal regulations, and aid impacted communities.

The public meeting will be held in person at:

Radon Conference Room, Water Campus Conference 2955 Calle Agua Nueva, Tucson, AZ 85745

The public meeting will also be held virtually: <u>Click here to join the meeting</u>. If possible, it may be helpful for you to test connectivity on your own prior to the meeting by clicking on the "Join" link and ensuring your camera and microphone are functioning. Or join by phone: Call-in number +1 872-240-1286, Phone Conference ID: 644-861-278#

For those connecting via phone, the presentations will be available before the start of the meeting. Go to the SE AZ Citizens Forum page <u>https://www.ibwc.gov/meetings/category/southeast-arizona/</u> and look for the links for the 3/19/2024 meeting.

If you would like to speak during the public comment period, please sign up ahead of time by contacting Leslie Grijalva at leslie.grijalva@ibwc.gov or 915-832-4770 by noon on March 18, 2024.

News Media Contact :

Leslie Grijalva Email: <u>leslie.grijalva@ibwc.gov</u> Phone : 915-832-4770

SOUTHEAST ARIZONA CITIZENS FORUM

Tuesday March 19, 2024, at 4-6pm MST Radon Conference Room, Water Campus Conference 2955 Calle Agua Nueva, Tucson, AZ 85745 And via Teams Webinar

<u>Agenda</u>

- Welcome and Introductions
- The Status of TAAP Dr. Sharon B. Megdal, Director of the Water Resource Research Center at the University of Arizona
- Update on Elements Related to PFAS Matt Narter, R.G., Senior Hydrogeologist at the Arizona Department of Environmental Quality
- Public Comment
- Suggested Future Agenda Items

If you have a disability that you wish to self-identify confidentially that requires accommodation, please advise us ahead of time. For more information call 915-832-4770 or email leslie.grijalva@ibwc.gov.

Microsoft Teams meeting

Join on your computer, mobile app or room device Click here to join the meeting

> Meeting ID: 292 760 915 738 Passcode: dFammo Download Teams | Join on the web

Or call in (audio only) <u>+1 872-240-1286, 644861278#</u> United States, Chicago Phone Conference ID: 644 861 278# <u>Find a local number | Reset PIN</u>



Update on the Transboundary Aquifer Assessment Program, with a focus on the Arizona-Sonora Components

Sharon B. Megdal, Ph.D. US IBWC Southeast Arizona Citizens Forum March 19, 2024




smegdal@arizona.edu



wrrc.arizona.edu

2009-2019



Reflections on the 10th Anniversary of the Transboundary Aquifer Assessment Program and the Importance of its Joint Cooperative Process

by Sharon B. Megdal 08/23/2019

n August 19, 2009, the Principal Engineers representing the binational International Boundary and Water Commission (IBWC) signed the "Joint Report of the Principal Engineers Regarding the Joint Cooperative Process United States-Mexico for the Transboundary Aquifer Assessment Program" (Joint Report). <u>The Joint</u> <u>Report enabled scientists and government officials</u> from the United States and Mexico to partner in assessing their shared aquifers, an effort that aligns with principles that advance <u>sustainable groundwater management and</u> <u>governance</u>.



Reflections: On April 4, Easter, and the Earthquake

by Sharon B. Megdal

04/09/2021

In 2021, the Easter holiday once again fell on April 4, which happens to be my birthday. This coincidence previously happened in 1999 and 2010. For different reasons, I think back to both. In 1999, Tucson, Arizona experienced snow on Easter morning. The highly unusual April snowfall was beautiful and brief, with all signs of snow quickly disappearing as the sun came out and temperatures warmed. A very different natural phenomenon occurred during the afternoon hours of Easter 2010; a devastating earthquake lasting about 1.5 minutes hit northwestern Mexico and southern California. Measuring 7.2 on the moment magnitude scale, the 2010 Easter earthquake inflicted terrible damage, including destruction of water delivery infrastructure in Mexico.

2010-2021



Joint Report of the Principal Engineers Regarding the Joint Cooperative Process United States-Mexico for the Transboundary Aquifer Assessment Program

INTERNATIONAL BOUNDARY AND WATER COMMISSION UNITED STATES AND MEXICO

> El Paso, Texas August 19, 2009

JOINT REPORT OF THE PRINCIPAL ENGINEERS REGARDING THE JOINT COOPERATIVE PROCESS UNITED STATES-MEXICO FOR THE TRANSBOUNDARY AQUIFER ASSESSMENT PROGRAM

To the Honorable Commissioners, International Boundary and Water Commission, United States and Mexico, El Paso, Texas and Ciudad Juarez, Chihuahua.

Sirs:

We respectfully submit for your consideration this Joint Report recommending the joint cooperative process between the United States and Mexico to implement an assessment program for the transboundary aquifers shared by both countries.

I. Background

Since the decade of the 1970s, there exists within the framework of the International Boundary and Water Commission (IBWC), a process for the exchange of information on groundwater along the border between the United States and Mexico. Any issues of data or studies have been addressed on a case by case basis through mutual consultation as established in Resolution 6 of IBWC Minute No. 242.

By way of example, on December 2, 1997, the IBWC issued the "Joint Report of Principal Engineers Regarding Information Exchange and Mathematical Modeling in the El Paso, Texas and Ciudad Juarez, Chihuahua Area Aquifer." The IBWC arranged for the exchange of groundwater data between both countries and the development of a bilingual publication that was produced jointly under this effort.

On December 22, 2006, United States Public Law 109-448, the "United States-Mexico Transboundary Aquifer Assessment Act" was passed, establishing a program to evaluate transboundary aquifers between the United States and Mexico, which included the possibility of applying United States fluxds for assessment activities in Mexico.

II. International Boundary and Water Commission's Position and Process Framework

The IBWC, United States and Mexican Sections, are aware of the interest on both sides of the border to preserve and understand the aquifers used by both countries, whereby it is considered necessary to develop a team of binational experts to assess transboundary aquifers, exchange data, and if needed, develop new datasets.

Initiatives that include transboundary water resources are traditionally coordinated through the IBWC using the customary binational cooperation process used by both

INTERNATIONAL BOUNDARY AND WATER COMMISSION UNITED STATES AND MEXICO

Sections of the Commission. The IBWC, under this joint cooperative process, will provide the framework for coordination of binational aquifer assessment activities conducted by U.S. and Mexican agencies, universities, and others participating in the program.

III. Objectives

The objective of the joint cooperative process for groundwater research is to improve the knowledge base of transboundary aquifers between the United States and Mexico.

To further this process, the following will be carried out within the IBWC framework:

- Facilitate the exchange of data and assure the concurrence of the United States and Mexico for binational aquifer assessment activities.
- 2. Facilitate agreement on the aquifers that will be evaluated jointly.
- Establish and coordinate binational technical advisory committees for each identified transboundary aquifer.
- Establish an official repository for binational project reports developed under the program.

IV. Framework/Process (Roles and Responsibilities)

- Either of the two countries can propose an aquifer to study. Within the IBWC framework it will be determined whether the proposal is in the common interest and, as appropriate, a joint program developed.
- For projects selected, the IBWC will coordinate with agencies from both countries to jointly define the scope of the assessment leading to a binational scope.
- Binational Technical Groups will be established, coordinated by the IBWC, to address and define the scope of each joint assessment.
- The IBWC will facilitate concurrence of joint work plans.
- 5. Whoever carries out the joint studies will update the Binational Technical Groups with the progress of the projects as frequently as is agreed upon in each case, and these Groups will make appropriate observations and recommendations until the studies are accepted.
- The final reports which proceed from the joint studies will be published in English and Spanish and will be made available for publication once they have been approved within the IBWC framework.

V. Funding

Each country will be responsible for any costs on projects conducted in its territory, in addition to selecting the participants and consultants to carry out the studies in that country. Either country may contribute to costs for work done in the other country. This contribution will be distributed according to the process agreed upon through the IBWC.

All projects and measures considered under this joint cooperative process are subject to the availability of funds and it is understood that agreeing to pursue with the evaluation

2

INTERNATIONAL BOUNDARY AND WATER COMMISSION UNITED STATES AND MEXICO

of a specific project or activity does not commit any of the participants to provide funding for the execution of projects and measures.

VL Principles of the Agreement

- The activities described under this agreement should be beneficial to both countries.
- The aquifers to be jointly studied, as well as the scope of the studies or activities to be done on each aquifer, should be agreed upon within the framework of the IBWC.
- The activities should respect the legal framework and jurisdictional requirements of each country.
- No provision set forth in this agreement will limit what either country can do independently in its own territory.
- No part of this agreement may contravene what has been stipulated in the Boundary and Water Treaties between the two countries.
- 6. The information generated from these projects is solely for the purpose of expanding knowledge of the aquifers and should not be used by one country to require that the other country modify its water management and use.

VII. Communication and Use of Information

- The IBWC will be an official repository of records generated by the binational projects, meetings, studies, and any information exchanged and/or presented. The final joint binational reports will be available to the public in each country and will be posted on the website of each Section of the Commission once they have been approved within the framework of the IBWC.
- Information obtained and used as part of binational activities should be considered as official data and should be shared without any restrictions with stakeholders in both countries who participate in the joint projects.
- 3. Credit will be given to those who provide information.

RECOMMENDATION

That the activities for the joint cooperative process related $p_{\rm the}$ transboundary aquifer assessment program be adopted by the International Boundary and Water Commission in accordance with the terms described in the present Joint **Kepst**.



https://www.ibwc.gov/wp-content/uploads/2023/05/Joint Report TAAP 081909.pdf




Arizona Water Resource



Front-Row View of Federal Water Lawmaking Shows Process Works

U.S. - Mexico Transboundary Aquifer Assessment Act pondered, passed and signed



"Laws are like sausages, it is better not to see them being made." I am not sure what to make of this remark since lawmaking, not sausage making, is my interest. It is an interest that recently broadened when I had the privilege of testifying before the Water and Power Subcommittee of the House Resources Committee on the United States-Mexico

Transboundary Aquifer Assessment Act. This bill, numbered 5 214 in the Senate and HR 469 in the House, gained final approval in the wee hours of the 109th Congress and was signed by the President on December 22. My previous involvement in lawmaking had been at the state level

The program's purpose is to provide state, national and local officials with information to address pressing water resource challenges in the U.S.-Mexico border region. As finalized, the act authorizes the Secretary of the Interior, through the U.S. Geologie Survey, to collaborate with the states of Arizona, New Mexico and Texas, the country of Mexico, and others to conduct hydrologic characterization, mapping and assessments of priority transboundary aquifers. For Arizona, the two priority transboundary aquifers established in the legislation are the Santa Cruz River Valley and San Pedro aquifers. The program is authorized for ten years.

Working on obtaining Congressional approval of this bill was a learning experience. I had once provided written testimony to a Congressional subcommittee, but I had not previously had the opportunity to provide oral testimony.

The acting USGS director and I were the only witnesses. Some unexpected, tough questions came up at the hearing regarding the bill's connection to the Colorado River and the treaty with Mexico. The Subcommittee chairman held the bill to allow additional comments. Through the assistance of staff to Senators Kyl and Bingaman, respectively, amendments to address multiple concerns with the bill's language were developed.

In contrast to sausage making, which must be a very messy business, I was participating in a carefully crafted lawmaking process involving compromise and clarification to achieve agreement and support

As a witness on the bill, I first provided written testimony and then was given a few minutes to present oral remarks at the hearing. The oral remarks were not expected to be the same as the written testimony. I emphasized the importance of the bill by making the following points.

I testified that the transboundary aquifer assessment program will assist federal, state and local officials address critical water resource challenges in the U.S.-Mexico border region. The act will build the scientific foundation for addressing daunting and acute



by Sharon Megdal

Southwest, especially along the border where population continues to grow rapidly on both sides. Water resource issues become more complex and acute along the shared border where understanding aquifer characteristics is critical to the human health and economic vitality of this region. Along the border many and varied interests need to cooperate and participate to address water issues.

I told how the modeling and data base developed as part of the program will address important water quantity questions including those associated with salinity and toxins. Further complicating border water issues are the different water quality standards and the physical relationship between surface water and subsurface flows asociated with transboundary aquifers that raise special challenges.

I also told the subcommittee that the program authorized by this bill will meet a criterial need by establishing a partnership of federal, state and local governments, university researchers and others to provide scientific information on transboundary aquifers.

I informed the committee that the need for additional scientific information on water resources is well recognized. For example, in fall 2004, the 85th Arizona Town Hall concluded that "[to] avoid crisis management, Arizona must engage in long-term planning based on good science and data collection that should be made widely available throughout the state." Town Hall participants were calling for sound science and data as well as the dissemination of the information to avoid erisis. The program authorized by the bill envisions the partnerships necessary to accomplish these tasks.

I noted the widespread support for the bill from governmental and non-governmental entities. In addition, a 2005 United States-Mexico Border Governors Conference declaration emphasized the importance of the program by calling for a collaborative work program that includes "the permanent exchange of data and information regarding surface and ground water along the border ... "

Passage of the act demonstrated once again that water policy making is a bi-partisan exercise. All recognize the need for sound information to develop good water policies to ensure needed water supplies to accommodate the rapid growth of the border regions Funding for this newly authorized program is needed, and the hard work of obtaining federal appropriations now begins.

The University of Arizona's Water Resources Research Center and its sister centers in New Mexico and Texas are expected to work closely with USGS and collaborators on developing this program. I thank those who helped us get this far and look forward to working on implementing this legislation.

Public Policy Review

The Cooperative Framework for the Transboundary Aquifer Assessment Program: A Model for Collaborative Transborder Studies

Sharon B. Megdal

Being part of the team working on the Transboundary Aquifer Assessment Program (TAAP) continues to be gratifying. The International Boundary and Water Commission's (IBWC) recent publication of the Binational Study of the Transboundary San Pedro Aquifer (San Pedro Study) marked a milestone This publication is noteworthy in that it is a first-ever binationally prepared, fully bilingual aguifer assessment, and because it was subject to peer review on both sides of the border. Also noteworthy is the framework for cooperation that has guided the team's multidisciplinary and trans-disciplinary collaborative assessment work. Signed on August 19, 2009, IBWC's "Joint Report of the Principle Engineers Regarding the Joint Cooperative Process United States-Mexico for the Transboundary Aquifer Assessment Program* (Cooperative Framework) took considerable time to develop. The successful ongoing collaboration confirms the value of the time spent at the front-end to develop the Cooperative Framework. The team was able to persevere despite uncertain and very limited funding and the challenges of working in different languages and across an international border. I believe strongly that the Cooperative Framework can serve as a model for both transboundary water studies across the globe, whether or not focused on groundwater.

By way of background, TAAP got its start on the U.S. side with the signing of U.S. Public Law 109-448, the Transboundary AguiferAssessmentAct. in late 2006. I had the honor of serving as the sole non-federal witness at the May 2006 House of Representatives subcommittee hearing on the proposed legislation. The Act articulated U.S. interest in engaging in

Arizona Water Resource • Summer 2017



28

binational aquifer assessments of specified priority aquifers. While the Act indicated that IBWC would be consulted "as appropriate", it soon became clear that IBWC involvement would be central to development of the type of assessment authorized by the Act. (For more information on the IBWC, including the Commissioners and staff for the U.S. and Mexican sections, see ibwc.gov and cila.sre.gob.mx/cilanorte.)

TAAP forum in Sierra Vista, AZ lune 20 2017

The Cooperative Framework establishes that the binational program will be called the Transboundary Aquifer Assessment Program and that the IBWC will serve as the Binational Coordinating Agency. It confirms that the U.S. and Mexican sections are aware of the value of developing an understanding of the aquifers used by both countries. The Cooperative Framework acknowledges the need to develop a team of binational experts to assess aquifers, exchange data, and if necessary develop new datasets. The document states that the "IBWC, under this joint cooperative process, will provide the framework for coordination of binational assessment activities conducted by U.S. and Mexican agencies, universities, and others participating in the program," ... "to improve the knowledge base of transboundary aquifers between the United States and Mexico". Additional key provisions include assuring that both countries concur on transboundary aquifer assessment activities and specifying binational technical advisory committees for each identified transboundary aquifer. The IBWC was named as the official repository for binational project reports to be published in Spanish and English. Importantly, IBWC is responsible for developing a joint program and for determining whether a proposed aquifer study is in the interest of both countries. The IBWC also coordinates with agencies for both countries in defining the scope of the assessment and facilitating agreement on work plans. However, the Cooperative Framework specifies that "each country will be responsible for any costs on projects conducted in its territory, in addition to selecting the participants and consultants to carry out the studies in that country. Each country may contribute to costs for work done in the other country, and the IBWC will coordinate any flow of funds across the border." The six principles of agreement, which appear toward the end of the three-page document, make it clear 73

wrrc.arizona.edu



Reflections: On a Busy Spring

by Sharon B. Megdal 07/07/2023

🝸 t is July, more than three months since my last *Reflections*, which was written from the UN Water Conference on World Water Day. The reason for the gap: an overabundance of work-related activities. Teaching, project work, L engagement and speaking activities, media interviews, and more have kept me very busy.

Informing audiences of many kinds about our water situation has always been meaningful for me. Interest in understanding the complicated and uncertain implications to Arizona of low Colorado River flows has never been higher. Groundwater issues are of heightened interest as well. Whether the audience consists of students in my graduate course "Water Policy in Arizona and Semi-arid Regions." community groups, conference/workshop attendees (including international), and/or the media, it's always necessary to provide sufficient context and nuance. Though I have been complimented for explaining complex water issues concisely. I find it increasingly difficult to deliver quick summaries and explanations. Uneven impacts across geographic regions, across jurisdictions, and across and among water using sectors make generalizations impossible. Two examples drive this home

The first relates to the impacts of Colorado River cutbacks. Statements like "Arizona's priority is junior to that of California" and "deliveries of Colorado River water to Arizona agriculture have been cut" must be corrected. While it is true that Central Arizona Project (CAP) water is junior to California's Colorado River water deliveries. not all Colorado River water used by Arizona entities and jurisdictions, including Native Nations, is junior to California's. Moreover, within the Central Arizona Project's three-county service area (Maricopa, Pinal, and

Pima Counties), different water-using groups have been assigned different priorities, with agricultural CAP water deliveries generally assigned low priority. Outside of the CAP service area, agriculture may have high priority water rights. Many audiences, including news media from across the world, need assistance in understanding these complexities. More than ever, I am spending considerable time providing background. Showing maps can help, so I often use maps of water use and land ownership from the WRRC's Water Map Poster to drive home the point that situations vary considerably across Arizona

The second example relates to the early June release by the Arizona Department of Water Resources (ADWR)



Selected maps from the WRRC Arizona Water Map Poster





72

Reflections: Testifying on Reauthorization of the Transboundary Aquifer Assessment Program

Images: Subcommittee on Water, Wildlife and Fisheries legislative hearing, Oct. 25, 2023

by Sharon B. Megdal 10/27/2023

n October 25, 2023, I had the honor of presenting testimony on H.R. 5874 at the U.S. House of Representatives Committee on Natural Resources, Subcommittee on Water, Wildlife and Fisheries. H.R. 5874, introduced by Arizona District 6 Representative Juan Ciscomani, amends the United States-Mexico Transboundary Aquifer Assessment Act by reauthorizing the United States-Mexico transboundary aquifer assessment program. In addition, the bill, co-sponsored by New Mexico District 1 Representative Melanie Stansbury, modifies a restriction on designation of additional transboundary aquifers along the border shared by Arizona and the state of Sonora, Mexico.

The subcommittee heard several bills. First, House subcommittee members, along with the bills' sponsors, had the opportunity to offer remarks. Then each of the invited witnesses had five minutes to comment on one or more of the bills, after which the witnesses were available to answer questions. Prior to the hearing, I submitted written testimony, from which I drew my five minutes of strictly timed oral testimony.

In his remarks at the **subcommittee legislative hearing**, Representative Ciscomani noted that water security is on the top of Arizonans' minds and underscored the importance of groundwater to communities along the border, many of which are rural and underserved. He highlighted the transboundary aquifer assessment program's role in assisting communities shape their water futures.

Representative Jim Kolbe (1942–2022), who represented Southern Arizona in Congress from 1985 to 2007, was the House sponsor of the bill to establish a transboundary aquifer assessment program. Representative Kolbe invited me to testify in May 2006 on H.R. 469, which was identical to the Senate bill introduced by Senators Jeff Bingaman of New Mexico and Jon Kyl of Arizona. Representative Raúl Grijalva (District 7), who has represented Arizona's border communities since 2003 and serves as House Natural Resources Committee Ranking Member, has likewise advanced the program.

I reflected on my first experience delivering oral testimony to a congressional subcommittee in my early 2007 essay, <u>Front-Row View of Federal Water Lawmaking Shows Process Works</u>. This latest opportunity to offer testimony on the program prompted me to reflect on the value of the program. What follows is the essence of my submitted written H.R. 5874 testimony. I omit the opening and closing remarks of thanks and the screenshot of the bulletin on the Binational Study of the Transboundary San Pedro Aquifer that was appended to my written testimony. It contains a summary of what this program has accomplished and where it is heading. I am proud to have worked on this cooperative binational program and how the partners are working strategically to foster understanding of the characteristics of shared aquifers. I invite you to email me comments and/or questions at **smegdal@arizona.edu**.

Directly from the testimony of Sharon B. Megdal with respect to H.R. 5874 dated October 25, 2023:

Background

Like elsewhere in the Southwest – and the Nation – water security and reliability are critical concerns along the border shared by the United States and Mexico. Along the border, groundwater is a particularly important source of water for many communities, and it is the only source for some. Due to its invisibility, assessment of groundwater quantity and quality are needed. Characterizing groundwater conditions and aquifer properties will enable communities along the border to understand their water supply conditions and the implications of their water utilization. Assessments enable more informed decision making by water users, water managers, and policy makers at multiple levels.

The original legislation authorizing the Transboundary Aquifer Assessment Program, codified as P.L 109-448, became law in late 2006. It authorized the Secretary of the Interior, through the U.S. Geologic Survey (USGS), to collaborate with the states of Arizona, New Mexico and Texas, the country of Mexico, and others to characterize priority transboundary aquifers. The Act established a partnership between the USGS and the federally authorized water resources research institutes per the Water Resources Research Act of 1964, as amended, for the participating states. The University of Arizona Water Resources Research Center, for which I serve as Director, is the federally authorized water institute for Arizona, with the New Mexico Water Resources Research Institute at New Mexico State University and the Texas Water Resources Institute at Texas A&M University being the other two participating university partners. I had the honor or providing testimony at the May 2006 House hearing on the original authorization, H.R. 469 at the time, and I have been involved in implementing the program ever since its approval. This testimony reflects this involvement, along with perspectives gained from my professional academic and non-academic work on groundwater policy and management that extends beyond 30 years.

Aquifers contain the groundwater on which many communities across the country depend. Because groundwater is not visible or accessible like river water, assessments are necessary to characterize the water quantity and quality of the resource, including the rate at which groundwater is being depleted and recharged. Many communities along our shared border with Mexico rely on groundwater. Current research has established that close to 30 aquifers along this border can be considered transboundary. The national frameworks of the United States and Mexico for managing groundwater are quite different. How states and communities within the United States manage groundwater varies considerably. The Transboundary Aquifer Assessment Program authorized by P.L. 109-448 has enabled collaborative research on groundwater and the aquifers that hold it, along with binational dialogue, which has contributed considerably to developing a common understanding of

this critically important water resource. With sound, verifiable information in hand, water users, water managers, and policy makers are better equipped to make decisions to support the longterm viability of their economies and communities along the border.

An Overview of Transboundary Aquifer Assessment Program Efforts to Date

The Transboundary Aquifer Assessment Program has focused on the four priority aquifers specified in P.L. 109-448, which are shown on the map on the right. The map can be accessed at <u>https://webapps.</u> usgs.gov/taap/index.html.

Given the program's focus on internationally shared aquifers, the











DR. MEGDAL


San Pedro Report completed in 2016 Santa Cruz Report nearing finalization







2021-2023



Contents

bout the Editors
reface to "Advances in Transboundary Aquifer Assessment"
anne-Marie Matherne and Sharon B. Megdal advances in Transboundary Aquifer Assessment leprinted from: <i>Water</i> 2023, <i>15</i> , 1208, doi:10.3390/w15061208
Ghafi Weekes and Gail Krantzberg wenty-First Century Science Calls for Twenty-First Century Groundwater Use Law: A ketrospective Analysis of Transboundary Governance Weaknesses and Future Implications in he Laurentian Great Lakes Basin ketrointed from: Water 2021, 13, 1768, doi:10.3390/w13131768
acob D. Petersen-Perlman, Tamee R. Albrecht, Elia M. Tapia-Villaseñor, Robert G. Varady nd Sharon B. Megdal cience and Binational Cooperation: Bidirectionality in the Transboundary Aquifer Assessment lrogram in the Arizona-Sonora Border Region leprinted from: <i>Water</i> 2021, <i>13</i> , 2364, doi:10.3390/w13172364
lia M. Tapia-Villaseñor and Sharon B. Megdal The U.SMexico Transboundary Aquifer Assessment Program as a Model for Transborder Groundwater Collaboration Jeprinted from: <i>Water</i> 2021, <i>13</i> , 530, doi:10.3390/w13040530
Iolly Brause rust, Risk, and Power in Transboundary Aquifer Assessment Collaborations Leprinted from: Water 2021, 13, 3350, doi:10.3390/w13233350
osé Ismael Minjárez Sosa, Grisel Alejandra Gutiérrez Anguamea, Rogelio Monreal, rancisco Javier Grijalva Noriega and Elia M. Tapia-Villaseñor Iydrogeomorphologic Mapping of the Transboundary San Pedro Aquifer: A Tool for iroundwater Characterization eprinted from: Water 2022, 14, 906, doi:10.3390/w14060906
ylon Shamir, Elia M. Tapia-Villaseñor, Mary-Belle Cruz-Ayala and Sharon B. Megdal 1 Review of Climate Change Impacts on the USA-Mexico Transboundary Santa Cruz River asin leprinted from: Water 2021, 13, 1390, doi:10.3390/w13101390
lia M. Tapia-Villaseñor, Eylon Shamir, Mary-Belle Cruz-Ayala and Sharon B. Megdal ssessing Groundwater Withdrawal Sustainability in the Mexican Portion of the ransboundary Santa Cruz River Aquifer leprinted from: Water 2022, 14, 233, doi:10.3390/w14020233
cott Ikard, Andrew Teeple and Delbert Humberson Gradient Self-Potential Logging in the Rio Grande to Identify Gaining and Losing Reaches cross the Mesilla Valley leprinted from: <i>Water</i> 2021, <i>13</i> , 1331, doi:10.3390/w13101331
eff D. Pepin, Andrew J. Robertson and Shari A. Kelley alinity Contributions from Geothermal Waters to the Rio Grande and Shallow Aquifer System n the Transboundary Mesilla (United States)/Conejos-Médanos (Mexico) Basin
deprinted from: Water 2021, 14, 33, doi:10.3390/w14010033

Ana Cristina Garcia-Vasquez, Alfredo Granados-Olivas, Zohrab Samani and Alexander Fernald Investigation of the Origin of Hueco Bolson and Mesilla Basin Aquifers (US and Mexico) with Isotopic Data Analysis Andrew J. Robertson, Anne-Marie Matherne, Jeff D. Pepin, Andre B. Ritchie, Donald S. Sweetkind and Andrew P. Teeple et al. Mesilla/Conejos-Médanos Basin: U.S.-Mexico Transboundary Water Resources Rosario Sanchez and Laura Rodriguez Transboundary Aquifers between Baja California, Sonora and Chihuahua, Mexico, and California, Arizona and New Mexico, United States: Identification and Categorization Rocky Talchabhadel, Helene McMillan, Santosh S. Palmate, Rosario Sanchez, Zhuping Sheng and Saurav Kumar Current Status and Future Directions in Modeling a Transboundary Aquifer: A Case Study of Hueco Bolson Alex Mayer, Josiah Heyman, Alfredo Granados-Olivas, William Hargrove, Mathew Sanderson and Erica Martinez et al. Investigating Management of Transboundary Waters through Cooperation: A Serious Games Case Study of the Hueco Bolson Aquifer in Chihuahua, Mexico and Texas, United States

https://www.mdpi.com/books/book/7794



MDPI

Article

The U.S.-Mexico Transboundary Aquifer Assessment Program as a Model for Transborder Groundwater Collaboration

Elia M. Tapia-Villaseñor ^{1,*} and Sharon B. Megdal ²





MDF

Article

Assessing Groundwater Withdrawal Sustainability in the Mexican Portion of the Transboundary Santa Cruz **River Aquifer**

Elia M. Tapia-Villaseñor ^{1,*}, Eylon Shamir ², Mary-Belle Cruz-Ayala ³ and Sharon B. Megdal ³



Review

A Review of Climate Change Impacts on the USA-Mexico Transboundary Santa Cruz River Basin

Eylon Shamir^{1,*}, Elia M. Tapia-Villaseñor², Mary-Belle Cruz-Ayala³ and Sharon B. Megdal⁴





water

Article

Hydrogeomorphologic Mapping of the Transboundary San Pedro Aquifer: A Tool for Groundwater Characterization

José Ismael Minjárez Sosa, Grisel Alejandra Gutiérrez Anguamea, Rogelio Monreal, Francisco Javier Grijalva Noriega and Elia M. Tapia-Villaseñor *

https://www.mdpi.com/journal/water/special issues/transboundary aquifer

Draft USGS/WRRI Joint 5-year Strategic Plan, FY23-27

Five tasks, with subtasks identified.

- 1. Stakeholder Engagement and Capacity Building
 - 1. Binational workshop
 - 2. Stakeholder mapping
 - 3. Stakeholder engagement activities
- 2. Socio-Economic Context, Governance, and Policy
 - 1. Basic demographics of border communities
 - 2. The importance of groundwater to regional economic activities
 - 3. Cultural beliefs and practices related to shared water resources
 - 4. Governance structures or frameworks and relevant policy
- 3. Binational Groundwater Atlas: Data Management, Mapping, and Visualization
- 4. Aquifer prioritization and vulnerability assessment
- 5. Hydrologic Studies to Understand Water Availability Challenges Facing Transboundary Aquifers – Stressors from Population, Industry, Agriculture, Drought, and Climate Variability
 - 1. Improve understanding of water availability and risks to sustainable resource development

Binational modeling vs single-country modeling of a transboundary aquifer

Focus of WRRC efforts (Team members: Megdal, Elia Tapia and Eylon Shamir)

- 1. Collaborative efforts identified through the TAAP Cooperative Framework
 - 1. Participate in the completion of the Binational Study of the Transboundary Santa Cruz Aquifer (Santa Cruz Study)
 - 2. Participate in binational and regional TAAP meetings, workshops, roundtables, focus groups, etc.
- 2. Hydrologic and hydrogeologic characterizations
 - 1. Transboundary San Pedro and Santa Cruz data collection and monitoring efforts
 - 2. Assessment of climate variability and water resources management impact on groundwater availability
- 3. Transboundary San Pedro and Santa Cruz data collection and monitoring efforts
 - 1. Inventory of available science, GIS layers, and hydro-meteorological data
- 4. Socioeconomic characterization of selected border communities and examination of modes of governance
 - 1. Basic demographics of border communities and the importance of groundwater to local and regional economic activities
- 5. Stakeholder engagement
 - 1. Develop a map of key stakeholders involved in transboundary groundwater activities and decisionmaking
 - 2. Stakeholder engagement activities

TAAP Reauthorization Legislation

118TH CONGRESS 1ST SESSION H.R. 5874

010

To amend the United States-Mexico Transboundary Aquifer Assessment Act to reauthorize the United States-Mexico transboundary aquifer assessment program.

IN THE HOUSE OF REPRESENTATIVES

OCTOBER 3, 2023 Mr. CISCOMANI (for himself and Ms. STANSBURY) introduced the following bill; which was referred to the Committee on Natural Resources

A BILL

To amend the United States-Mexico Transboundary Aquifer Assessment Act to reauthorize the United States-Mexico transboundary aquifer assessment program.

1 Be it enacted by the Senate and House of Representa-

2 tives of the United States of America in Congress assembled,

3 SECTION 1. SHORT TITLE.

7

4 This Act may be cited as the "Transboundary Aqui-

5 fer Assessment Program Act" or the "TAAP Act".

6 SEC. 2. REAUTHORIZATION OF TRANSBOUNDARY AQUIFER

ASSESSMENT PROGRAM.

8 (a) DESIGNATION OF PRIORITY TRANSBOUNDARY

9 AQUIFERS.—Section 4(c)(2) of the United States-Mexico

 $\mathbf{2}$

Transboundary Aquifer Assessment Act (42 U.S.C. 1962
 note; Public Law 109–448) is amended by striking "New

3 Mexico or Texas" and inserting "New Mexico, Texas, or

4 Arizona (other than an aquifer underlying Arizona and

5 Sonora, Mexico, that is partially within the Yuma ground-

6 water basin designated by the order of the Director of the

7 Arizona Department of Water Resources dated June 21,8 1984)".

9 (b) AUTHORIZATION OF APPROPRIATIONS.—Section
10 8(a) of the United States-Mexico Transboundary Aquifer
11 Assessment Act (42 U.S.C. 1962 note; Public Law 109–
12 448) is amended by striking "fiscal years 2007 through
13 2016" and inserting "fiscal years 2025 through 2035".
14 (c) SUNSET OF AUTHORITY.—Section 9 of the United
15 States-Mexico Transboundary Aquifer Assessment Act (42
16 U.S.C. 1962 note; Public Law 109–448) is amended by

17 striking "enactment of this Act" and inserting "enactment

18 of the Transboundary Aquifer Assessment Program Act".

0

Testimony before U.S. House of Representatives Committee on Natural Resources Subcommittee on Water, Wildlife and Fisheries With respect to H.R. 5874 To amend the United States-Mexico Transboundary Aquifer Assessment Act to reauthorize the United States-Mexico transboundary aquifer assessment program.

Written Testimony of Sharon B. Megdal, Ph.D. Director, Water Resources Research Center, A Cooperative Extension Center Faculty Member, Department of Environmental Science and Cooperative Extension The University of Arizona, Tucson, Arizona

October 25, 2023

November 9, 2023

Mr. Thomas Shipman, Jr. Sent via email thomas.shipman@mail.house.gov U.S. House of Representatives Committee on Natural Resources Subcommittee on Water, Wildlife and Fisheries Washineton, DC 20513

Dear Mr. Shipman,

Attached to this letter please find responses to the questions transmitted via letter dated October 30, 2023, from Representative Cliff Bentz, Chairman, Subcommittee on Water, Wildlife and Fisheries.

I thank Representative Ciscomani for these questions and Chairman Bentz for the opportunity to provide these written responses. Please let me know if you have any questions about these responses.

Sincerely,

Sharm & Megdal

Sharon B. Megdal, Ph.D. Director, University of Arizona Water Resources Research Center Professor, Department of Environmental Science C.W. and Modene Neely Endowed Professor Distinguished Outreach Professor

https://wrrc.arizona.edu/publication/reflections-testifyingreauthorization-transboundary-aquifer-assessment-program

Appropriations for all of the US TAAP efforts through FY2023 (WRRC has received 1/6 of the amount listed)

Federal TAAP Appropriations through FY2023					
FY2008	\$~500,000				
FY2009	\$500,000				
FY2010	\$1,000,000				
FY2016	\$1,000,000				
FY2017	\$1,000,000				
FY2018	\$1,000,000				
FY2019	\$1,000,000				
FY2020	\$1,000,000				
FY2021	\$1,000,000				
FY2022	\$1,000,000				
FY2023	\$1,000,000				
TOTAL	\$10,000,000				

Some complementary efforts

TRANSBOUNDARY AQUIFERS : CHALLENGES AND THE WAY FORWARD

TOPIC 2 : GOVERNANCE OF TBAS: STRENGTHENING COOPERATION

TOPIC 2/Paper 5

Reaching Groundwater Agreements on the Border Between Mexico and the United States: Science and Policy Fundamentals

Sharon B. Megdal¹, Stephen Mumme², Roberto Salmon³, Rosario Sánchez⁴, Elia M. Tapia-Villaseñor⁵, Mary-Belle Cruz Ayala⁶, and Óscar Ibañez⁶

Abstract

https://unesdoc.unesco.org/ark:/48223/pf00003 83775/PDF/383775eng.pdf.multi OPEN ACCESS
 Water Economics and Policy, (2023) 2371007 (11 pages)
 © The Author(s)
 DOI: 10.1142/S2382624X23710078



Policy Nook

Published 25 January 2024

Crafting Binational Groundwater Agreements: Preconditions for Progress Along the Mexico-U.S. Boundary

Stephen Mumme, Sharon B. Megdal*, Rosario Sanchez, Holly Brause, Roberto Salmón, Elia Tapia-Villaseñor, Oscar Ibáñez, Carlos de la Parra and Mary-Belle Cruz Ayala *smegdal@arizona.edu

https://www.worldscientific.com/doi/ep df/10.1142/S2382624X23710078

Additional

DRAFT – Not for citation or circulation – Prepublication version of chapter in *Handbook of Water Diplomacy*, Shafiqul Islam, Kevin Smith, Martina Klimes, and Aaron Salzberg, eds., Routledge Press.

Factors that Contribute to Successful Diplomatic Outcomes: Case Study of the Colorado River Basin Cross-boundary Institution

Sharon B. Megdal ORCID.org/0000-0001-7781-297X

Abstract

This case study provides insights regarding factors that contribute to successful cross-boundary diplomatic outcomes in the Colorado River Basin. The highlighted factors are based on the author's study of and participation in water policy and management within the Colorado River Basin, along with observations of other areas. The Colorado River, which provides water to seven states in the western United States, two states in Mexico, and several Native Nations, has experienced stressed hydrologic conditions since the turn of the century. These conditions have often required difficult negotiations on matters related to sharing the burden of reduced Colorado River water deliveries. Established by treaty, the International Boundary and Water Commission has demonstrated its ability to negotiate binding agreements to share shortages and address environmental concerns. Though the case study concentrates on the structure and processes of the International Boundary and Water Commission regarding Colorado River Basin transboundary diplomacy, the enumerated contributing factors to successful diplomatic outcomes have broad applicability in terms of community scale and conditions.

The seven factors:

- A functioning mechanism for cooperation, including knowledge co-production
- Mutual respect contributing to trust

14

- Involvement of interested parties (stakeholders)
- Good communication
- Persistence and Patience
- Eating with your partners

Will speak to matters related to transboundary (ground)water, the IBWC, and the Colorado River Basin at the 10th World Water Forum being held this May in Bali.

Opportunities and challenges

Opportunities

- Desire to work
 binationally
- Greater recognition of the role of groundwater
- Increased stakeholder engagement



Challenges

- Funding
 - Inconsistent across the countries
 - Inconsistent over time
 - Level and predictability
- Coordinating schedules





Thank you!

smegdal@arizona.edu

PFAS in Arizona

Matt Narter Senior Hydrogeologist

March 19, 2024



Clean Air, Safe Water, Healthy Land for Everyone



Per- and Polyfluoroalkyl Substances (PFAS)



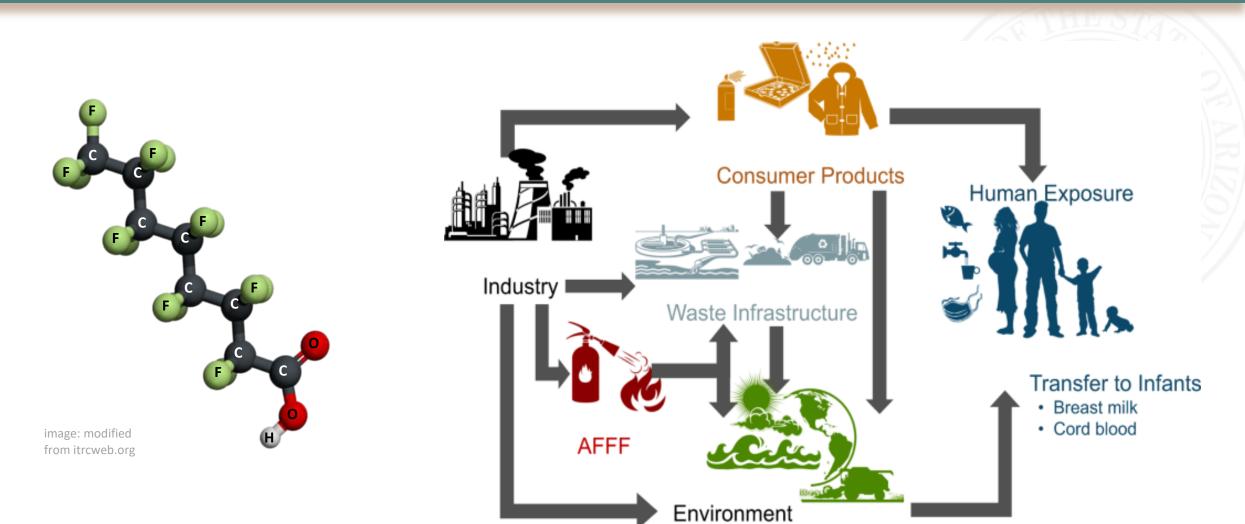


Figure 1 from Sunderland et al. (2019) Journal of Exposure Science & Environmental Epidemiology 29(2). doi:10.1038/s41370-018-0094-1



PFAS exposure has been linked to negative health effects

- Effects are based on length of exposure and concentration

Possible Health Effects

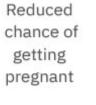




Increased risk of kidney and testicular cancer Increased cholesterol levels



ed ne nse

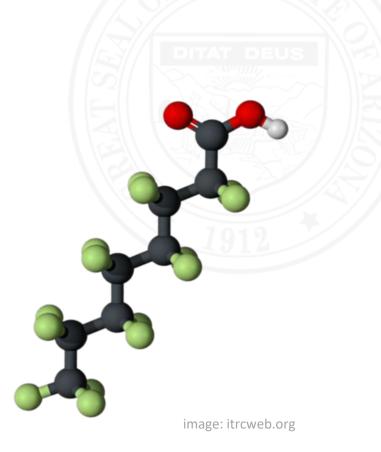


Negatively impacting growth, learning, and behavior of children

PFAS Health Advisories



	PFOA	PFOS	PFBS	GenX
2009	400	200		
2016*	70			
2022	0.004	0.02	2000	10



Note: Health advisories are expressed in units of parts per trillion (ppt)

*The 2016 health advisory level of 70 ppt was issued for PFOA and PFOS individually and as a combined concentration



March 2023:

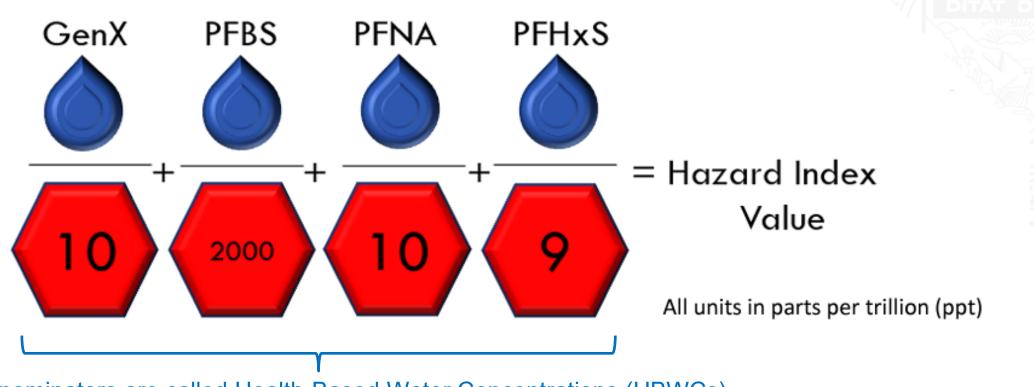
EPA <u>Proposed</u> Maximum Contaminant Levels (MCLs) for Drinking Water

- PFOA (4 ppt)
- PFOS (4 ppt)
- PFNA + PFHxS + PFBS + GenX Chemicals (Hazard Index)



Hazard Index





Denominators are called Health-Based Water Concentrations (HBWCs)

Figure modified from USEPA Office of Water

EPA PFAS Roadmap Actions

Safe Drinking Water Act

Proposed National Primary Drinking Water Regulation (3/2023)

CERCLA

Proposed Hazardous Substance Designation (9/2022)

Clean Water Act

Draft Aquatic Life Ambient Water Quality Criteria (4/2022)

RCRA

Proposed Hazardous Constituent Designation (1/2024)





ADEQ PFAS Approach



Healthy Drinking Water

- Gather and analyze data
- Advocate for additional resources
- Assist drinking water systems



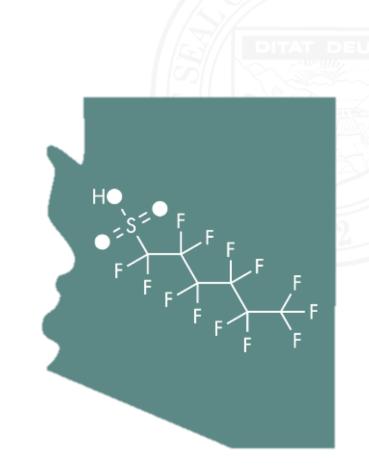
Balanced Resources

• Maximize the benefit of PFAS funding



Community Engagement


- Community outreach
- Web resource development



ADEQ Statewide PFAS Actions



- Targeted statewide PFAS screening drinking water, groundwater, wastewater, biosolids (2018-2022)
- AFFF take-back and replace pilot (2023)
- Expanded drinking water testing (2023-2024)



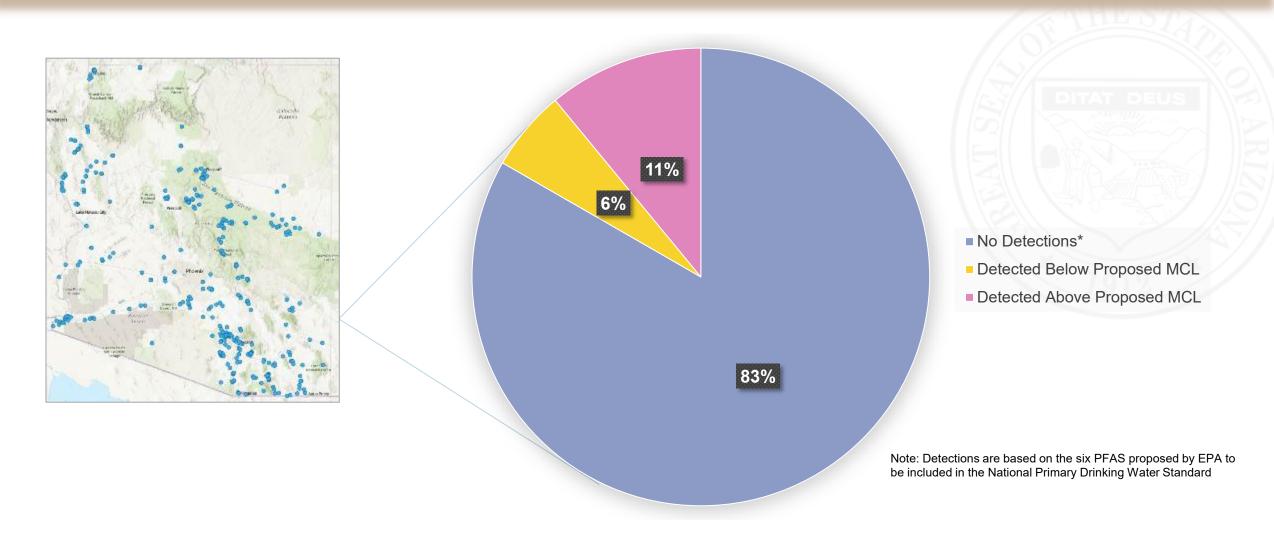
Drinking Water PFAS Testing Effort

- EPA's UCMR 5 requires PFAS sampling for systems serving 3,300 people or more
- ADEQ is sampling more than 700 smaller systems not included in UCMR 5
- Free testing allows systems to prepare for expected regulations



ADEQ Testing Results

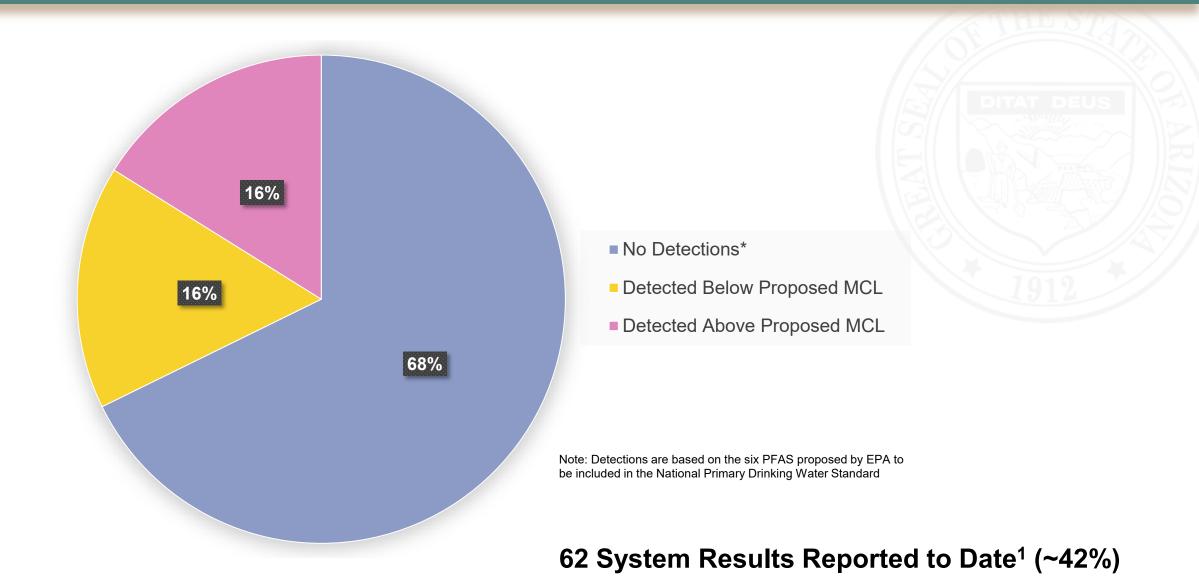




647 Systems Sampled to Date¹ (~90%)

UCMR 5 Testing Results

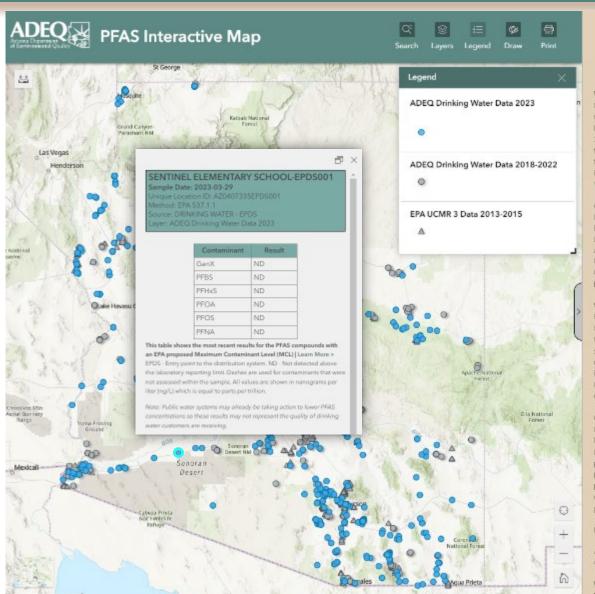




¹Results received by EPA as of 2/15/24

PFAS Testing Results





Est, USGS | County of Yavapar, Esti, HERE, Garmin, FAO, NOAA, USGS, Bureau of Land

Instructions >

What are PFAS?

Per- and polyfluoroalkyl substances (PFAS) are a group of man-made chemicals with fire-retardant properties that have been manufactured and used by a variety of industries since 1940. PFAS have been used commercially in the United States to make products like stain and water resistant carpet and textiles, food packaging, firefighting foam, as well as in other industrial processes. | EPA PFAS Webpage > | ATSOR PFAS Webpage >

On March 14, 2023, the U.S. EPA proposed a National Primary Drinking Water Regulation (NPDWR) to establish legally enforceable levels, called Maximum Contaminant Levels (MCLs), for six PFAS in dimking water; PFOA and PFOS as individual contaminants, and PFHxS, PFNA, PFBS, and HFPO-DA (commonly referred to as GenX Chemicals) as a mixture. ADEQ will be updating this map in light of the proposed NPDWR. | EPA Draft MCLs >

Why are we mapping PFAS data?

Regulation of PFAS is increasing at federal and state levels in the United States. New regulations are focusing on lowering the limits for acceptable levels of PFAS in groundwater and soil, as well as requiring remediation projects to address PFAS contamination. As developments continue to occur, it is increasingly important to understand the prevalence of PFAS in Arizona so that steps can be taken to reduce people's exposure to PFAS.

On March 14, 2023, the U.S. EPA proposed a National Primary Drinking Water Regulation (NPDWR) to establish legally enforceable levels, called Maximum Contaminant Levels (MCLs), for six PFAS in drinking water. EPA has proposed MCLs for PFOA and PFOS to be 4 parts per trillion (ppt) each. PFHx5, PFNA, PFBS, and GenX Chemicals are proposed to be regulated using a Hazard Index (HI). The HI is calculated using the concentration of each contaminant in ppt as follows:

HI = (PFHx5/9) + (PFNA/10) + (PFB5/2000) + (GenX/10)

An Hi greater than 1.0 would represent an exceedance of the MCL.

What is included on the map? The map displays the results of testing conducted by ADEQ.

Powered by Esri

azdeq.gov/MyCommunity



- \$42 million available through the Bipartisan Infrastructure Law for small or disadvantaged systems
- Additional \$5M in funding from the state budget designated for PFAS mitigation
- Funds to be allocated according to prioritization, which includes:
 - Magnitude of impact
 - Disadvantaged population
 - Co-contaminants



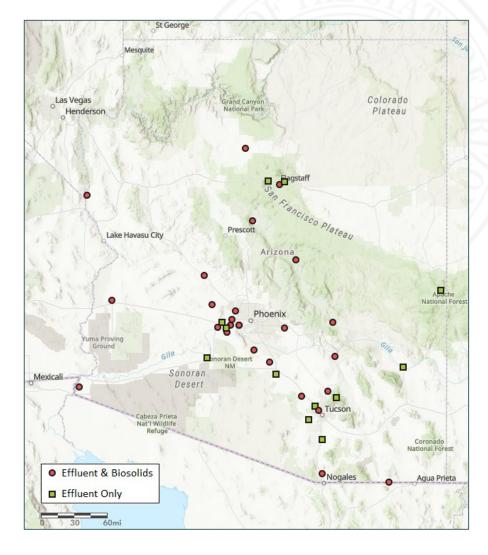
Effluent and Biosolids Study



- Sampling conducted in June 2022 and February 2023
- Analyzed for 40 PFAS using EPA method 1633

	Effluent	Biosolids
# of Samples	38	25
PFAS Detections	37	16
Mean*	167 ppt	60 ug/Kg
Median*	83 ppt	14 ug/Kg

^{*}Based on June 2022 results





February 2023 Results

	IOI (ppt)	Influent (ppt)	Effluent (ppt)	Biosolids (ug/Kg)
PFOS	48	38	28	280
PFOA	7.7	8.4	12	ND
PFBS	8.7	7.9	9.1	ND
PFHxS	ND	ND	10	ND
PFNA	ND	19	1.9	ND
Total PFAS	287.4	204.3	105.2	316.3
				ND- Not Detected

ND= Not Detected

 Continue to focus on healthy drinking water through outreach, technical assistance, and mitigation for

Looking Forward...

water providers

- Plan for the incorporation of final federal regulations within existing ADEQ programs
- Re-evaluate the approach as new federal regulations are proposed/finalized





Contacts & Resources



Matt Narter, PhD

Senior Hydrogeologist narter.matthew@azdeq.gov 520-770-3128

Paula Panzino

Chief Science Officer panzino.paula@azdeq.gov 602-771-6145

Matthew Olson

\$5M Grants/PFAS Sampling Project Manager olson.matthew@azdeq.gov 602-695-7518

Sara Konrad

\$42M Grants Project Manager konrad.sara@azdeq.gov 602-771-4734

www.azdeq.gov/pfas-resources

www.azdeq.gov/MyCommunity

Thank you!



Clean Air, Safe Water, Healthy Land for Everyone